

River basin management supported by INSPIRE

Andrej Abramić, Vanda Nunes de Lima, Paul Smits

European Commission/Joint Research Centre

Institute for Environment and Sustainability
Digital Earth and Reference Data Unit



12th European Conference "EUROPE INBO 2014" on the implementation of the Water Framework Directive

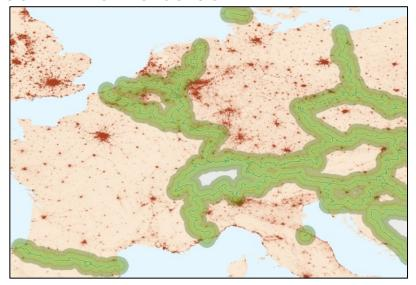
European Commission

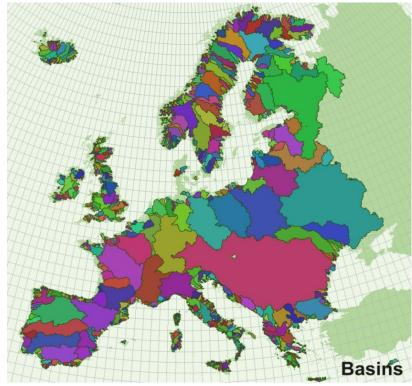
Why Europe needs a spatial data

infrastructure (SDI)?

•Natural Disasters and as well as other environmental phenomena do not stop at national borders!

•20% of the EU citizens(115 million) live within50 Km from a border






- 70% of all fresh water bodies in Europe are part of a transboundary river basin
- The EU Water Framework Directive 2000/60/EC - integrated river basin management for Europe





INSPIRE

"Infrastructure for Spatial Information in the European Community"



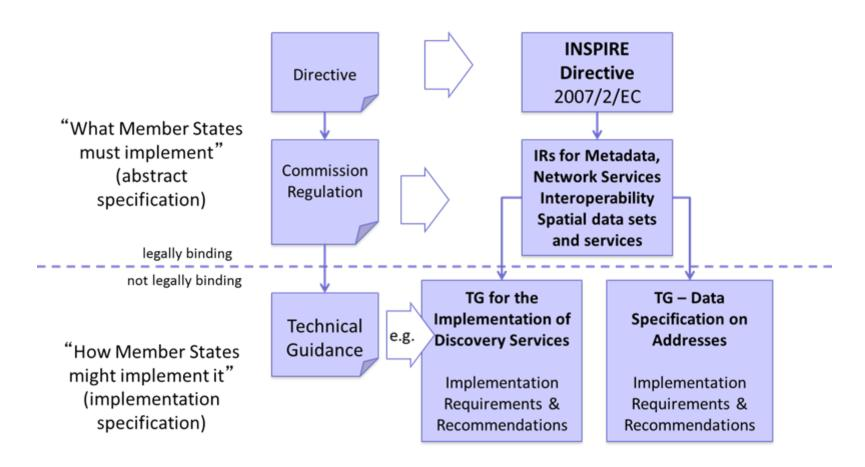
Set of European and national Legal Acts and their coordinated implementation

INSPIRE is built on the SDIs established and operated by the Member States





INSPIRE Directive 2007/2/EC - legal framework

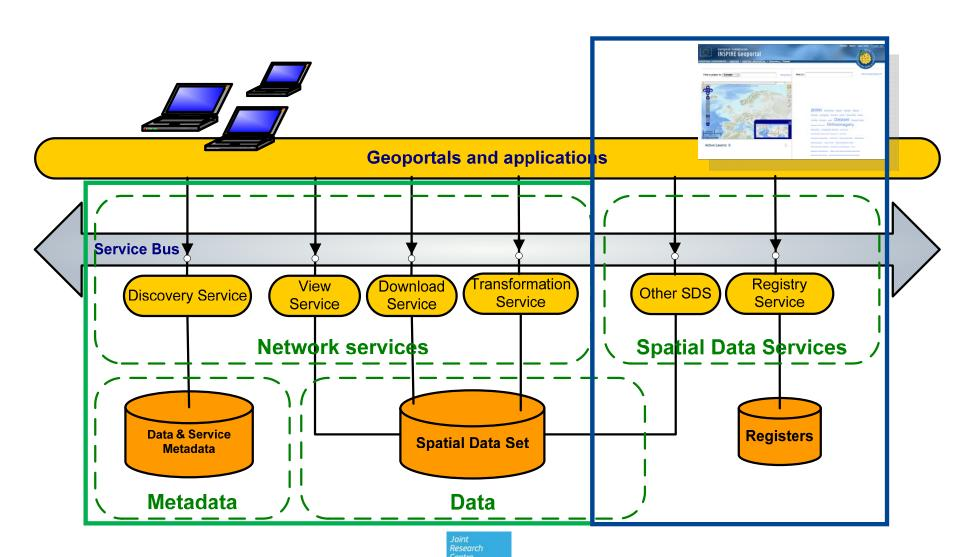


JRC is the technical coordinator http://inspire.ec.europa.eu/





INSPIRE architecture





INSPIRE thematic scope

Annex I

- 1. Coordinate reference systems
- 2. Geographical grid systems
- 3. Geographical names
- 4. Administrative units
- 5. Addresses
- 6. Cadastral parcels
- 7. Transport networks
- 8. Hydrography
- 9. Protected sites

Annex II

- 1. Elevation
- 2. Land cover
- 3. Ortho-imagery
- 4. Geology

Annex III

- 1. Statistical units
- 2. Buildings
- 3. Soil
- 4. Land use
- 5. Human health and safety
- 6. Utility and governmental services
- 7. Environmental monitoring facilities
- 8. Production and industrial facilities
- 9. Agricultural and aquaculture facilities
- 10.Population distribution demography

- 11. Area management/ restriction/regulation zones & reporting units
- 12. Natural risk zones
- 13. Atmospheric conditions
- 14. Meteorological geographical features
- 15. Oceanographic geographical features
- 16. Sea regions
- 17. Bio-geographical regions
- 18. Habitats and biotopes
- 19. Species distribution
- 20. Energy Resources
- 21. Mineral resources







INSPIRE thematic scope

Annex I

- 1. Coordinate reference systems
- 2. Geographical grid systems
- 3. Geographical names
- 4. Administrative units
- 5. Addresses
- 6. Cadastral parcels
- 7. Transport networks
- 8. Hydrography
- 9. Protected sites

Annex II

- 1. Elevation
- 2. Land cover
- 3. Ortho-imagery
- 4. Geology

Annex III

- 1. Statistical units
- 2. Buildings
- 3. Soil
- 4. Land use
- 5. Human health and safety
- 6. Utility and governmental services
- 7. Environmental monitoring facilities
- 8. Production and industrial facilities
- 9. Agricultural and aquaculture facilities
- 10.Population distribution demography

- 11. Area management/ restriction/regulation zones & reporting units
- 12. Natural risk zones
- 13. Atmospheric conditions
- 14. Meteorological geographical features
- 15. Oceanographic geographical features
- 16. Sea regions
- 17. Bio-geographical regions
- 18. Habitats and biotopes
- 19. Species distribution
- 20. Energy Resources
- 21. Mineral resources







INSPIRE thematic scope

Annex I

- 1. Coordinate reference systems
- 2. Geographical grid systems
- 3. Geographical names
- 4. Administrative units
- 5. Addresses
- 6. Cadastral parcels
- 7. Transport networks
- 8. Hydrography
- 9. Protected sites

Annex II

- 1. Elevation
- 2. Land cover
- 3. Ortho-imagery
- 4. Geology

Annex III

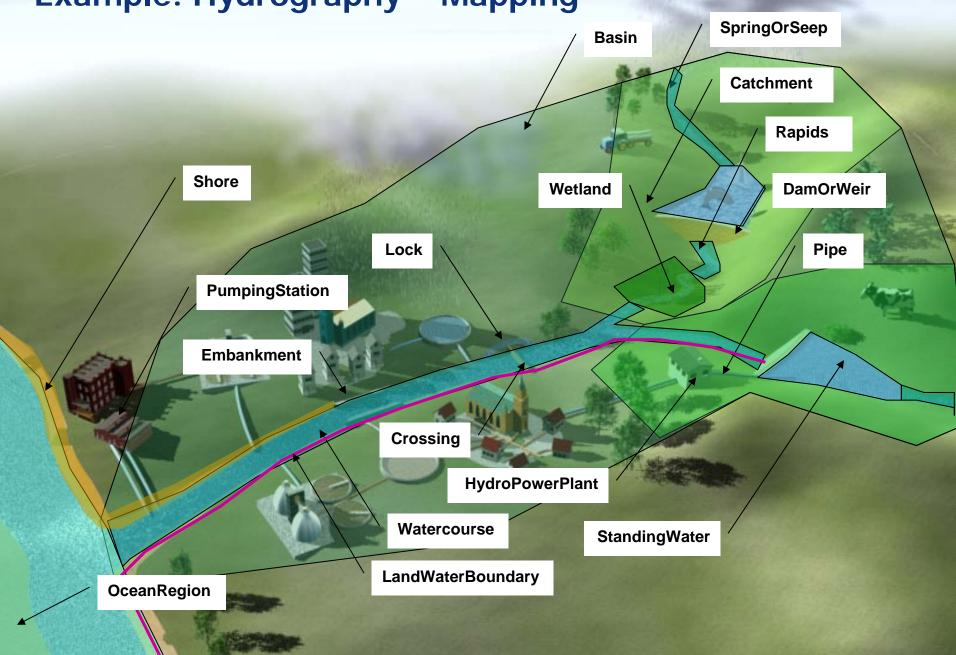
- 1. Statistical units
- 2. Buildings
- 3. Soil
- 4. Land use
- 5. Human health and safety
- 6. Utility and governmental services
- 7. Environmental monitoring facilities
- 8. Production and industrial facilities
- 9. Agricultural and aquaculture facilities
- 10.Population distribution demography

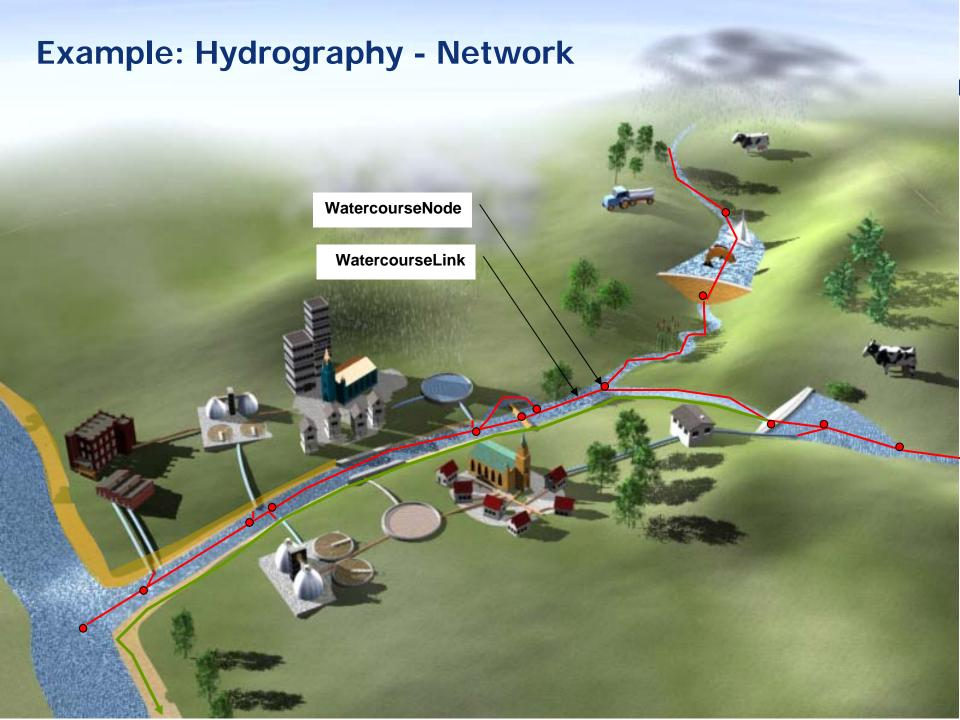
- 11. Area management/ restriction/regulation zones & reporting units
- 12. Natural risk zones
- 13. Atmospheric conditions
- 14. Meteorological geographical features
- 15. Oceanographic geographical features
- 16. Sea regions
- 17. Bio-geographical regions
- 18. Habitats and biotopes
- 19. Species distribution
- 20. Energy Resources
- 21. Mineral resources





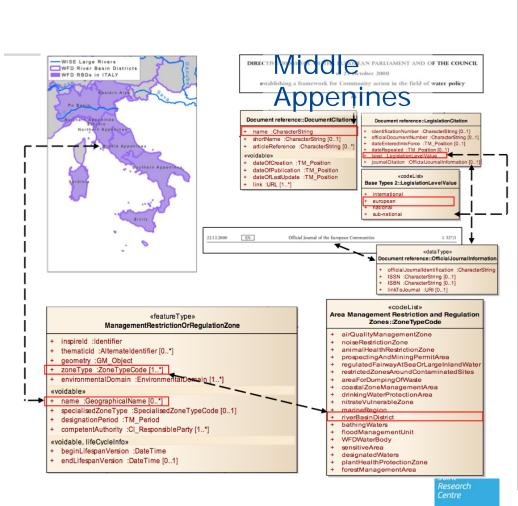
Example: Hydrography – Mapping

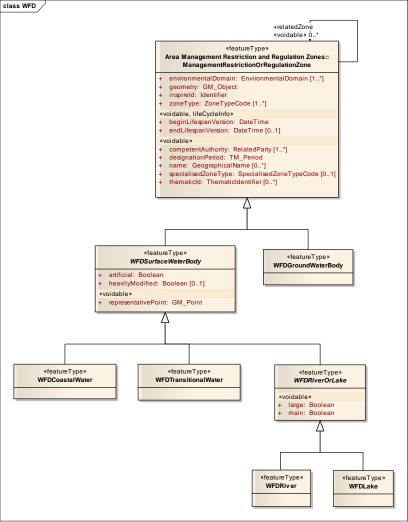






Example: River basin district





Example: Area management – WFD Reporting units



Example: Hydrography & Area management





Water Framework Directive 2000/60/EC INSPIRE PILOT

- Involved DG ENV, JRC, EEA WISE, MS's testing phase
- Scope is reporting on the RBMP 2015/2016
- Reproting schema on RBMP will incluede INSPIRE data model



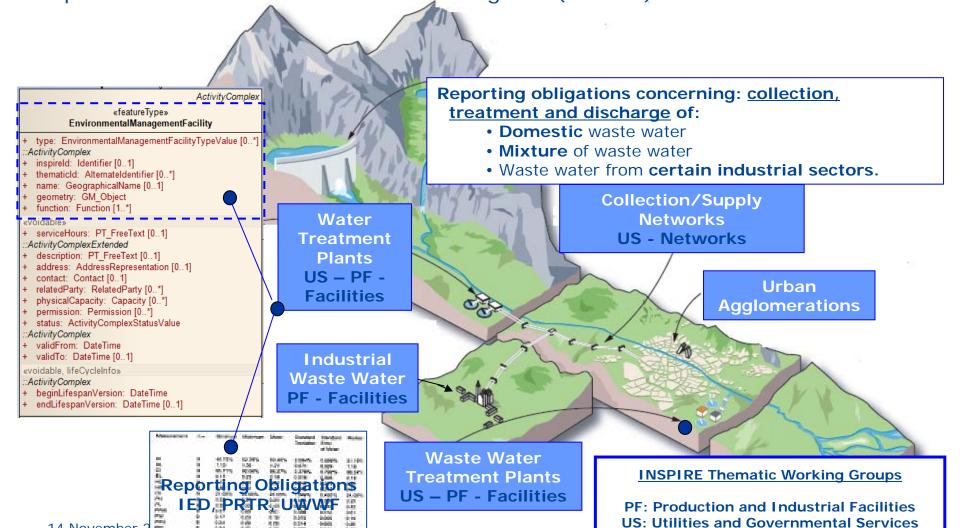


Waste Water Emissions

14 November 2

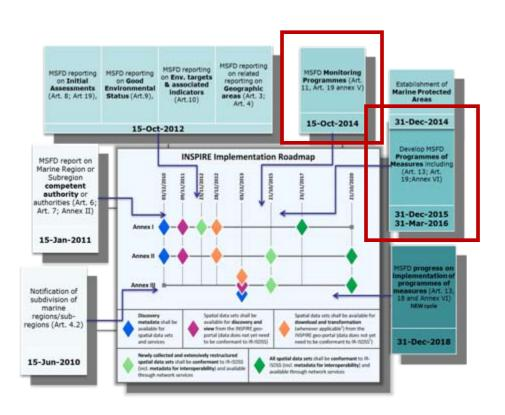
Industrial Emissions Directive 2010/75/EU – reporting European Pollutant Release and Transfer Register (E-PRTR)

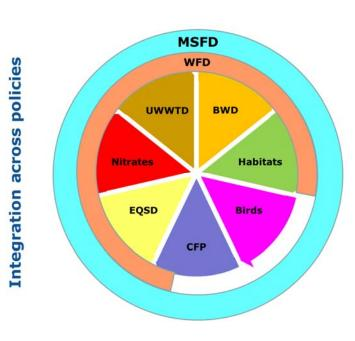
1.00 1.00 1.000 1.00 1.00 1.000 10.000 10.000 1.000 1.00 1.000 1.000 1.00 1.000





Marine pilot – Marine Strategy Framework Directive 2008/56/EC





07-Oct-2014 Call for expression of interest for individual experts and organizations to participate in the INSPIRE marine pilot – More info: http://inspire.jrc.ec.europa.eu/







Andrej Abramić

E-MAIL: andrej.abramic@jrc.ec.europa.eu

http://inspire.jrc.ec.europa.eu/

Thank you for your attention!

Questions?

